

# **GOOSE HOLLOW NEIGHBORHOOD** For lease - W Burnside & SW Alder

### BRAND NEW | GROUND FLOOR RETAIL, RESTAURANT, SERVICE SPACE

#### ADDRESS

1638 W Burnside Street | Portland, OR

#### AVAILABLE SPACE

Retail 1: 2,820 SF > can be combined for Retail 2: 1,515 SF > a total of 4,335 SF Retail 3: 1,590 SF Retail 1 and 3 in vanilla shell condition, ready to occupy

#### RENTAL RATE

Please call for details

#### TRAFFIC COUNTS

W Burnside St @ 17th Ave - 20,384 ADT ('22) SW Alder St @ 15th Ave - 7,933 ADT ('22)

#### HIGHLIGHTS

- Located in the vibrant Goose Hollow Neighborhood near Providence Park and Multnomah Athletic Club.
- Mixed-use building with 138 apartments above ground-floor retail.
- Large glass storefronts with excellent visibility from W Burnside St.
- Nearby businesses include Fred Meyer, Starbucks, Hotel DeLuxe, Migration Brewing, Jim Fisher Volvo, The Commodore Lounge, Marathon Taverna, Portland Gear, and many more.
- Available now!





Kathleen Healy 503.880.3033 | kathleen@cra-nw.com Ashley Heichelbech 503.490.7212 | ashley@cra-nw.com

#### 503.274.0211 www.cra-nw.com

PORTLAND, OR

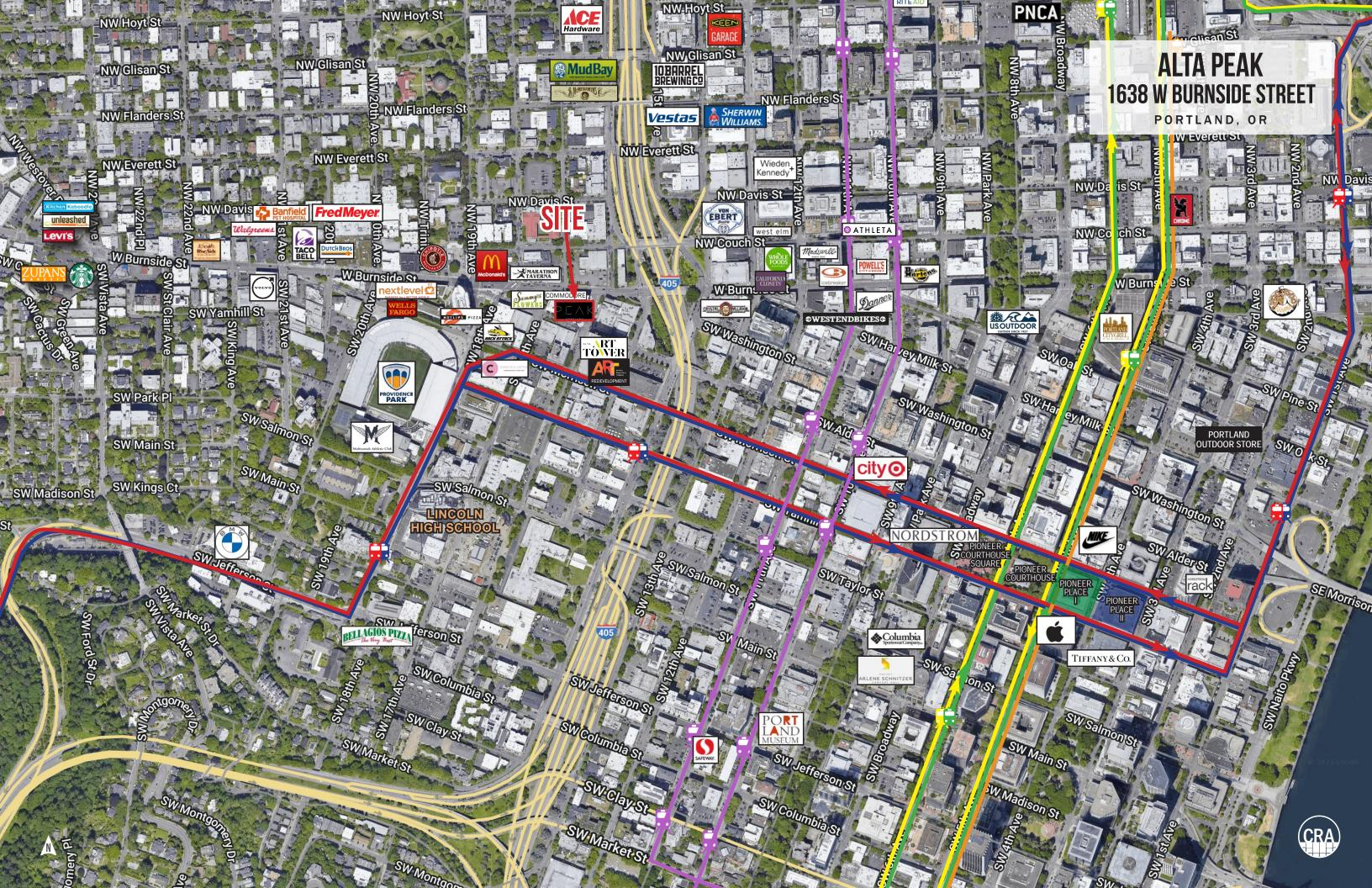


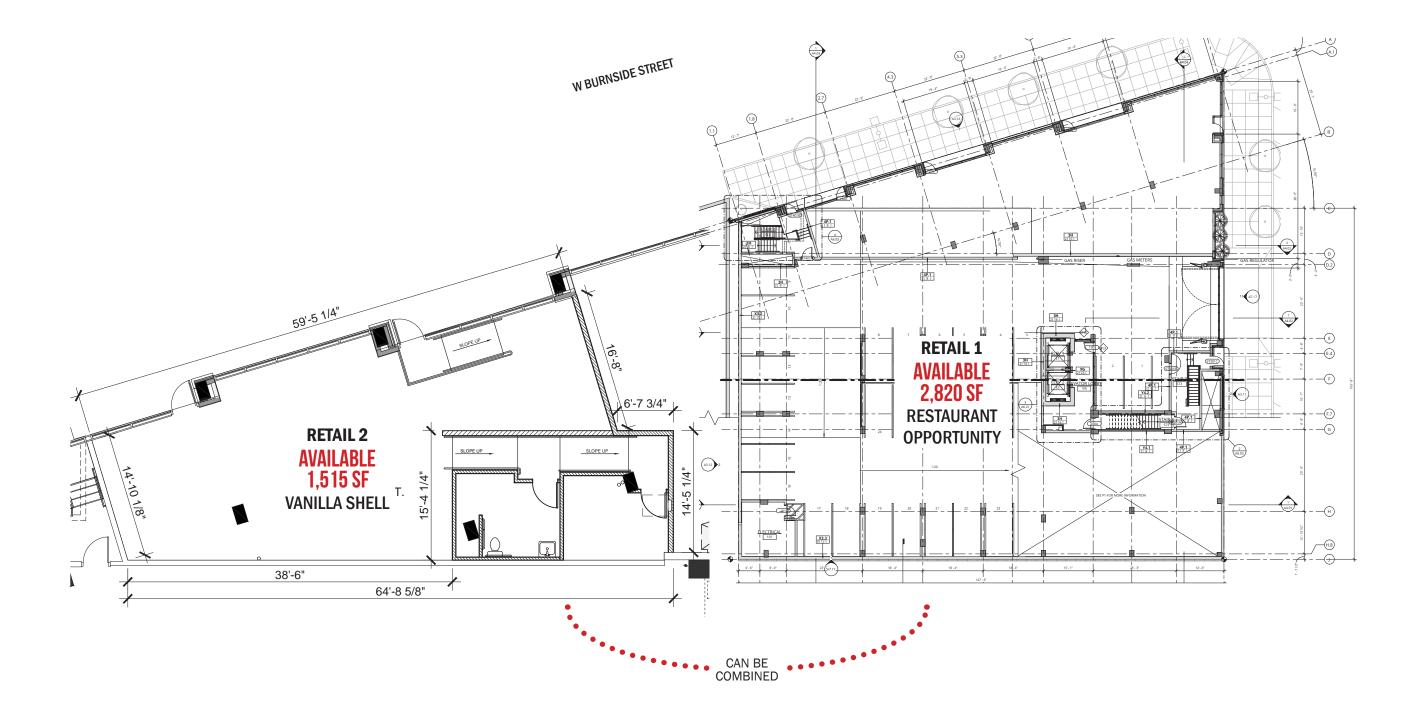














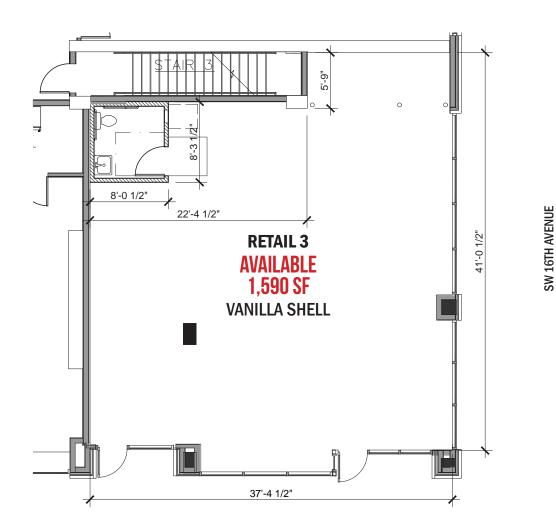
PORTLAND, OR

SW 16TH AVENUE

M

SITE PLAN | SECOND LEVEL

PORTLAND, OR



SW ALDER STREET



M



The information contained herein has been obtained from sources Commercial Realty Advisors NW LLC deems reliable. We have no reason to doubt its accuracy, but Commercial Realty Advisors NW LLC does not guarantee the information. The prospective buyer or tenant should carefully verify all information obtained herein.

#### DEMOGRAPHIC SUMMARY

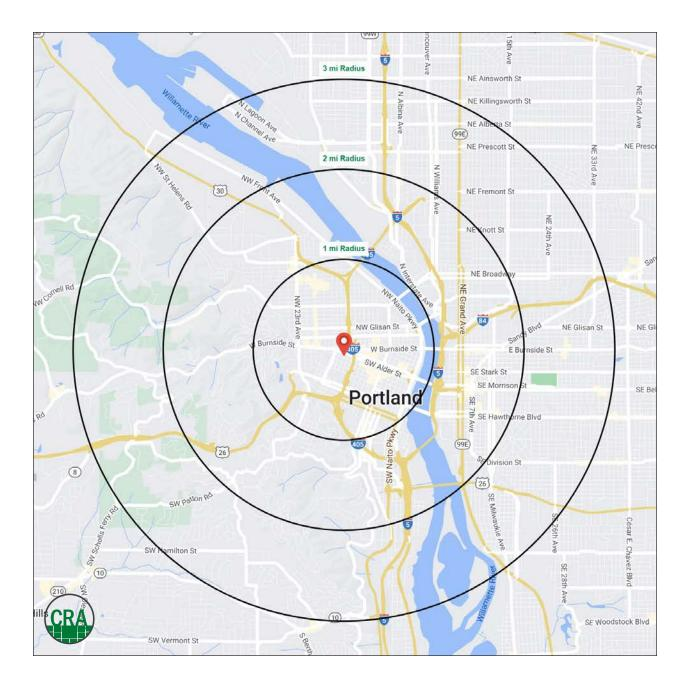
PORTLAND, OR

Source: Regis – SitesUSA (2023)	1 MILE	2 MILE	3 MILE
Estimated Population 2022	46,768	85,171	170,489
Projected Population 2027	47,104	86,705	176,586
Average HH Income	\$89,166	\$101,088	\$113,726
Median Home Value	\$624,241	\$659,595	\$644,775
Daytime Demographics 16+	118,742	213,661	282,310
Some College or Higher	85.2%	87.0%	87.3%



Daytime Demographics Age 16 Years or Over

1 MILE RADIUS



#### **Summary Profile**

2010-2020 Census, 2022 Estimates with 2027 Projections Calculated using Weighted Block Centroid from Block Groups



Lat/Lon: 45.5227/-122.6878

Alta Peak	1 mi	2 mi	3 mi
Portland, OR 97209	radius	radius	radius
Population			
2022 Estimated Population	46,768	85,171	170,489
2027 Projected Population	47,104	86,705	176,586
2020 Census Population	47,176	85,803	171,505
2010 Census Population	38,384	65,743	138,441
Projected Annual Growth 2022 to 2027	0.1%	0.4%	0.7%
Historical Annual Growth 2010 to 2022	1.8%	2.5%	1.9%
2022 Median Age	38.5	38.4	38.2
Households			
2022 Estimated Households	30,474	50,879	91,076
2027 Projected Households	31,126	52,452	95,299
2020 Census Households	30,739	51,281	91,346
2010 Census Households	23,606	38,070	71,836
Projected Annual Growth 2022 to 2027	0.4%	0.6%	0.9%
Historical Annual Growth 2010 to 2022	2.4%	2.8%	2.2%
Race and Ethnicity			
2022 Estimated White	71.7%	73.5%	75.6%
2022 Estimated Black or African American	4.8%	4.9%	5.4%
2022 Estimated Asian or Pacific Islander	10.4%	8.8%	7.0%
2022 Estimated American Indian or Native Alaskan	1.0%	1.0%	0.7%
2022 Estimated Other Races	12.0%	11.8%	11.3%
2022 Estimated Hispanic	13.1%	12.6%	10.7%
Income			
2022 Estimated Average Household Income	\$89,166	\$101,088	\$113,726
2022 Estimated Median Household Income	\$66,043	\$75,718	\$85,789
2022 Estimated Per Capita Income	\$59,194	\$61,303	\$61,289
Education (Age 25+)			
2022 Estimated Elementary (Grade Level 0 to 8)	1.8%	1.4%	1.2%
2022 Estimated Some High School (Grade Level 9 to 11)	2.3%	1.9%	1.8%
2022 Estimated High School Graduate	10.8%	9.7%	9.7%
2022 Estimated Some College	15.5%	15.0%	14.7%
2022 Estimated Associates Degree Only	4.8%	4.5%	4.6%
2022 Estimated Bachelors Degree Only	35.8%	37.4%	38.2%
2022 Estimated Graduate Degree	29.0%	30.1%	29.8%
Business			
2022 Estimated Total Businesses	9,102	15,185	21,898
2022 Estimated Total Employees	102,797	187,579	236,905
2022 Estimated Employee Population per Business	11.3	12.4	10.8
2022 Estimated Residential Population per Business	5.1	5.6	7.8

©2023, Sites USA, Chandler, Arizona, 480-491-1112 Demographic Source: Applied Geographic Solutions 11/2022, TIGER Geography - RS1

This report was produced using data from private and government sources deemed to be reliable. The information herein is provided without representation or warranty.

For more information, please contact:

ASHLEY HEICHELBECH 503.490.7212 | ashley@cra-nw.com KATHLEEN HEALY 503.880.3033 | kathleen@cra-nw.com

KNOWLEDGE

RELATIONSHIPS

EXPERIENCE



♀ 15350 SW Sequoia Parkway, Suite 198 • Portland, Oregon 97224
www.cra-nw.com 
夕 503.274.0211

The information herein has been obtained from sources we deem reliable. We do not, however, guarantee its accuracy. All information should be verified prior to purchase/leasing. View the Real Estate Agency Pamphlet by visiting our website, <u>www.cra-nw.com/home/agency-disclosure.html</u>. CRA PRINTS WITH 30% POST-CONSUMER, RECYCLED-CONTENT MATERIAL.